FULLY LEASED ON HAWTHORNE RARE SECOND GENERATION PRIME RETAIL SPACE

ADDRESS 3430 SE Hawthorne Blvd Portland, OR 97214

AVAILABLE SPACE

Fully Leased


RENTAL RATE Please call for details



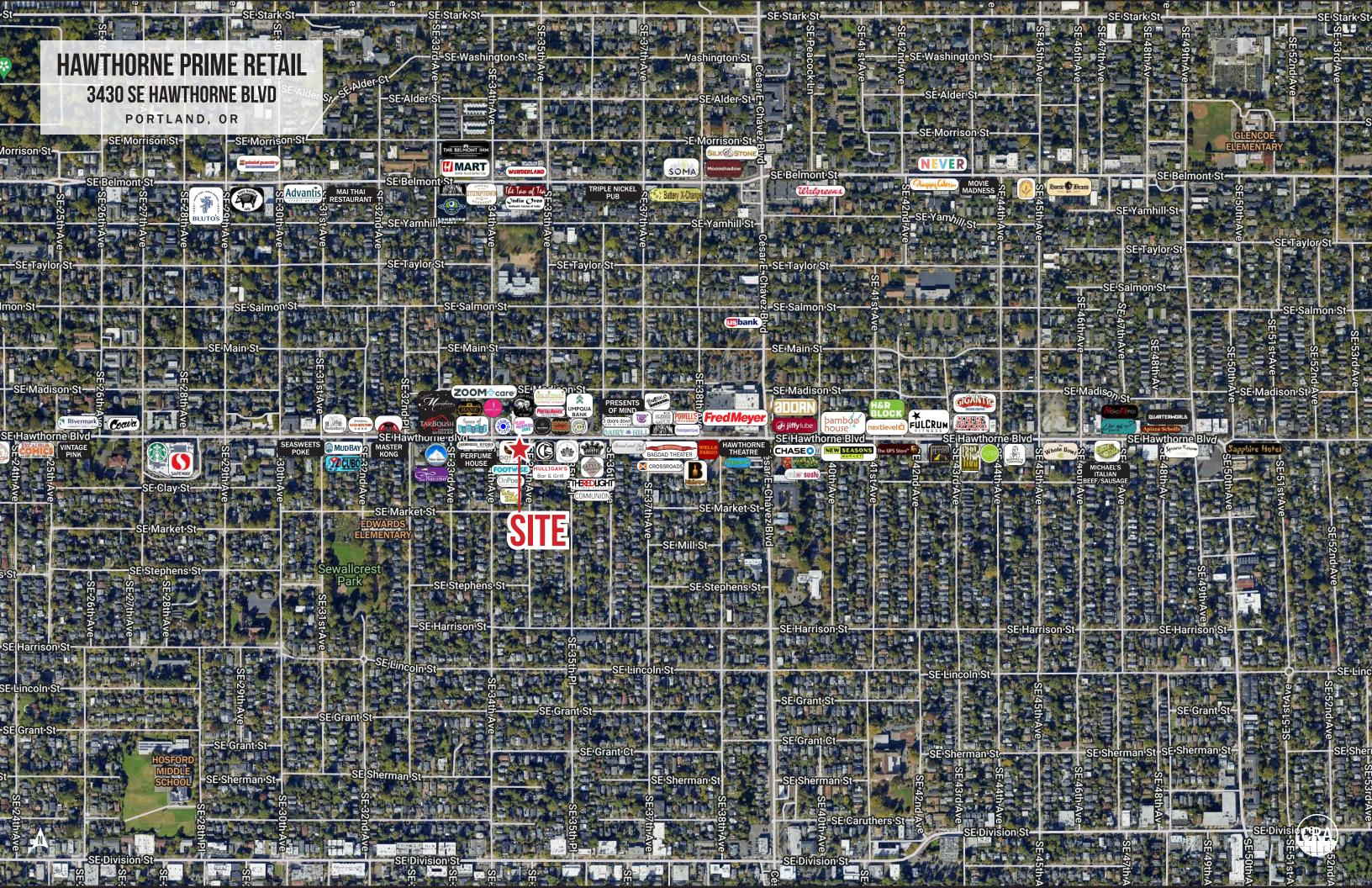
HIGHLIGHTS

- Prime retail space in the heart of the Hawthorne shopping district. Unbeatable location for retail tenants seeking second generation, maximum visibility, excellent co-tenancy and prime exposure. Join Dosha, Footwise and Way of Being!
- Nearby retailers and restaurants include Farmhouse Kitchen Thai Cuisine, Hello India, Harlow, Moberi, The Waffle Window, Bread & Ink Café, McMenamins Bagdad Theater & Pub, The Perfume House and more.

TRAFFIC COUNT SE Hawthorne Blvd - 19,104 ADT ('22)



Kathleen Healy 503.880.3033 | kathleen@cra-nw.com Ashley Heichelbech 503.490.7212 | ashley@cra-nw.com 503.274.0211 www.cra-nw.com



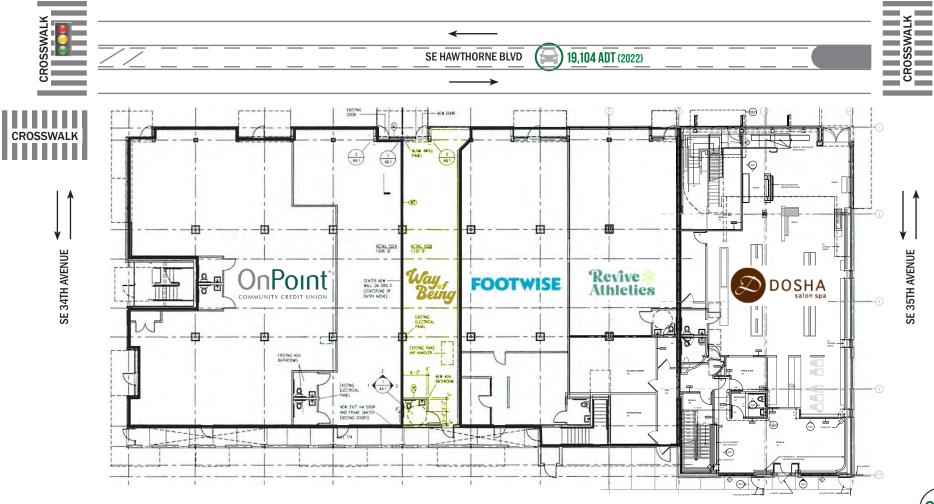


N

HAWTHORNE PRIME RETAIL 3430 SE HAWTHORNE BLVD

PORTLAND, OR

SITE PLAN



CRA

HAWTHORNE PRIME RETAIL 3430 SE HAWTHORNE BLVD

DEMOGRAPHIC SUMMARY

PORTLAND, OR

Source: Regis – SitesUSA (2024)	1 MILE	3 MILE	5 MILE
Estimated Population 2024	34,581	229,129	500,976
Estimated Households	16,972	113,633	233,216
Average HH Income	\$149,366	\$134,194	\$133,119
Median Home Value	\$686,255	\$643,789	\$606,977
Daytime Demographics 16+	18,329	261,824	465,618
Some College or Higher	88.9%	83.9%	79.0%



Median Home Value

36.2

REGON (14) JOHNS Columbia River 5 mi Radius ARK KENTON 5 SUN Governm BYP 30B UNIVERSITY BYP Island PIEDMONT (30B) ARBOR Columbia River NORTHEAST CULLY 205 BYP (30B) OVERLOOK ST ID 3 mi Radius Ri ROSE (99E) NORTHWEST Maywood ARGAY BOISE Park 30 ROSE CITY PARK (213) 5 84 HOLLYWOOD DISTRICT 1 mi Radius 😈 PEAL HAZELWOO OLD TOWN CHINATOWN MONTAVILL Portland MT. TABOR 0 MILL PARK HAWT DRNE (99E) 405 (26) HOSFORD-ABE NETHY RICHMOND (213) 5 26 ILBERT POWELLHURST-Q 205 SOUTHEAST sou PORTLAND (10) SOUTHWEST WOODSTOCK ills HILLSDALE (213) LENTS 5 MULTN HAM SELLWOOD en litford (99E) WEST PORTLAND PARK Southgate GPO 205 er Milwaukie Happy Vall (213) Englewood Dunthorpe Harmony Sunnyside (224)

Summary Profile

2010-2020 Census, 2024 Estimates with 2029 Projections Calculated using Weighted Block Centroid from Block Groups



Lat/Lon: 45.5119/-122.629

3430 SE Hawthorne Blvd	1 mi	3 mi	5 mi
Portland, OR 97214	radius	radius	radius
Population	-		
2024 Estimated Population	34,581	229,129	500,976
2029 Projected Population	33,146	224,368	491,701
2020 Census Population	37,147	232,027	509,543
2010 Census Population	32,147	202,209	451,265
Projected Annual Growth 2024 to 2029	-0.8%	-0.4%	-0.4%
Historical Annual Growth 2010 to 2024	0.5%	1.0%	0.8%
2024 Median Age	36.2	37.8	37.8
Households			
2024 Estimated Households	16,972	113,633	233,216
2029 Projected Households	16,430	112,983	232,004
2020 Census Households	17,543	111,684	228,840
2010 Census Households	15,222	94,823	199,202
Projected Annual Growth 2024 to 2029	-0.6%	-0.1%	-0.1%
Historical Annual Growth 2010 to 2024	0.8%	1.4%	1.2%
Race and Ethnicity			
2024 Estimated White	69.4%	70.8%	72.2%
2024 Estimated Black or African American	7.4%	6.6%	5.8%
2024 Estimated Asian or Pacific Islander	10.3%	9.6%	8.7%
2024 Estimated American Indian or Native Alaskan	0.4%	0.7%	0.8%
2024 Estimated Other Races	12.4%	12.3%	12.5%
2024 Estimated Hispanic	12.4%	12.0%	12.1%
Income			
2024 Estimated Average Household Income	\$149,366	\$134,194	\$133,119
2024 Estimated Median Household Income	\$111,351	\$99,648	\$96,623
2024 Estimated Per Capita Income	\$73,522	\$66,954	\$62,307
Education (Age 25+)			
2024 Estimated Elementary (Grade Level 0 to 8)	1.3%	2.0%	2.9%
2024 Estimated Some High School (Grade Level 9 to 11)	1.0%	2.6%	3.3%
2024 Estimated High School Graduate	8.8%	11.5%	14.9%
2024 Estimated Some College	14.5%	16.7%	17.7%
2024 Estimated Associates Degree Only	5.3%	5.5%	6.4%
2024 Estimated Bachelors Degree Only	41.7%	35.3%	32.5%
2024 Estimated Graduate Degree	27.3%	26.5%	22.5%
Business			
2024 Estimated Total Businesses	2,367	22,919	39,718
2024 Estimated Total Employees	11,067	198,877	328,575
2024 Estimated Employee Population per Business	4.7	8.7	8.3
2024 Estimated Residential Population per Business	14.6	10.0	12.6

©2024, Sites USA, Chandler, Arizona, 480-491-1112 Demographic Source: Applied Geographic Solutions 5/2024, TIGER Geography - RS1

This report was produced using data from private and government sources deemed to be reliable. The information herein is provided without representation or warranty.

For more information, please contact:

ASHLEY HEICHELBECH 503.490.7212 | ashley@cra-nw.com KATHLEEN HEALY 503.880.3033 | kathleen@cra-nw.com

KNOWLEDGE

RELATIONSHIPS

EXPERIENCE



♀ 15350 SW Sequoia Parkway, Suite 198 • Portland, Oregon 97224
www.cra-nw.com
夕 503.274.0211

The information herein has been obtained from sources we deem reliable. We do not, however, guarantee its accuracy. All information should be verified prior to purchase/leasing. View the Real Estate Agency Pamphlet by visiting our website, <u>www.cra-nw.com/home/agency-disclosure.html</u>. CRA PRINTS WITH 30% POST-CONSUMER, RECYCLED-CONTENT MATERIAL.